# **Draft Study Update**

## **Transportation Solutions for North Laredo**

OTH LAREDO-WEBB COUNT

THE CONTATION PLANNING


 $\bigstar$ 

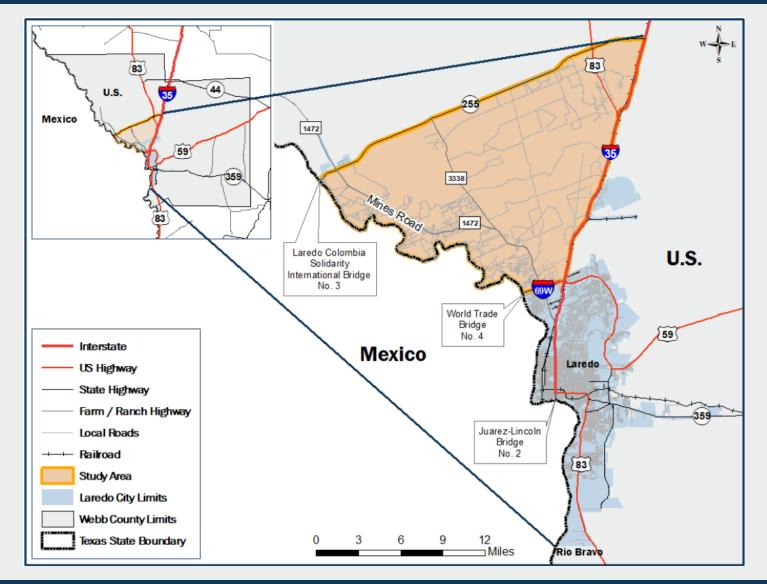
FREIGHT SERVICES

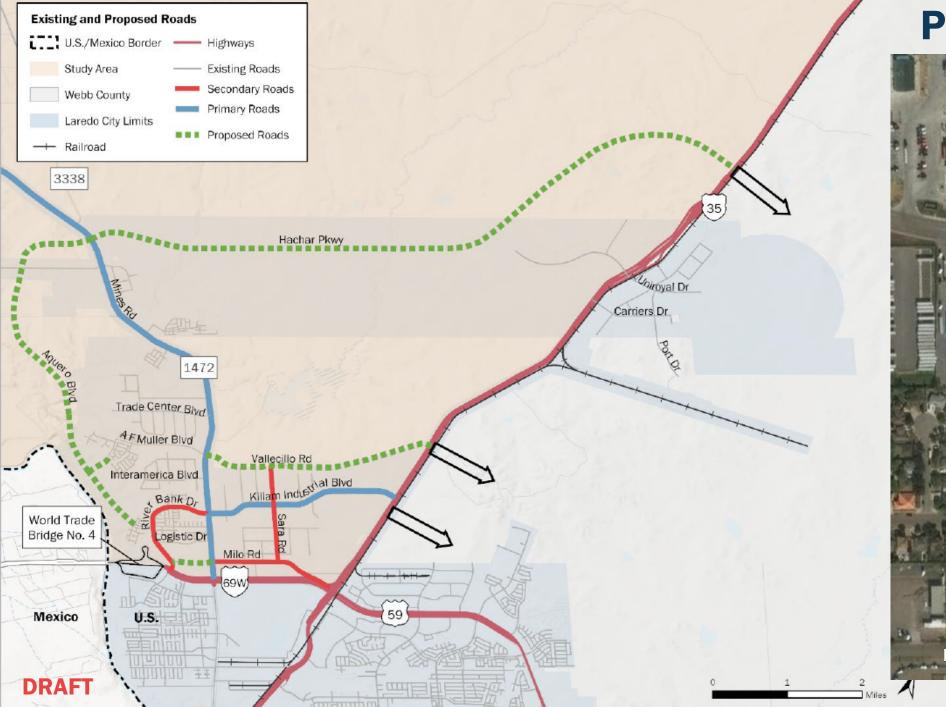
\*

**February 18, 2019** Laredo MPO Policy Committee

### **Study Area**

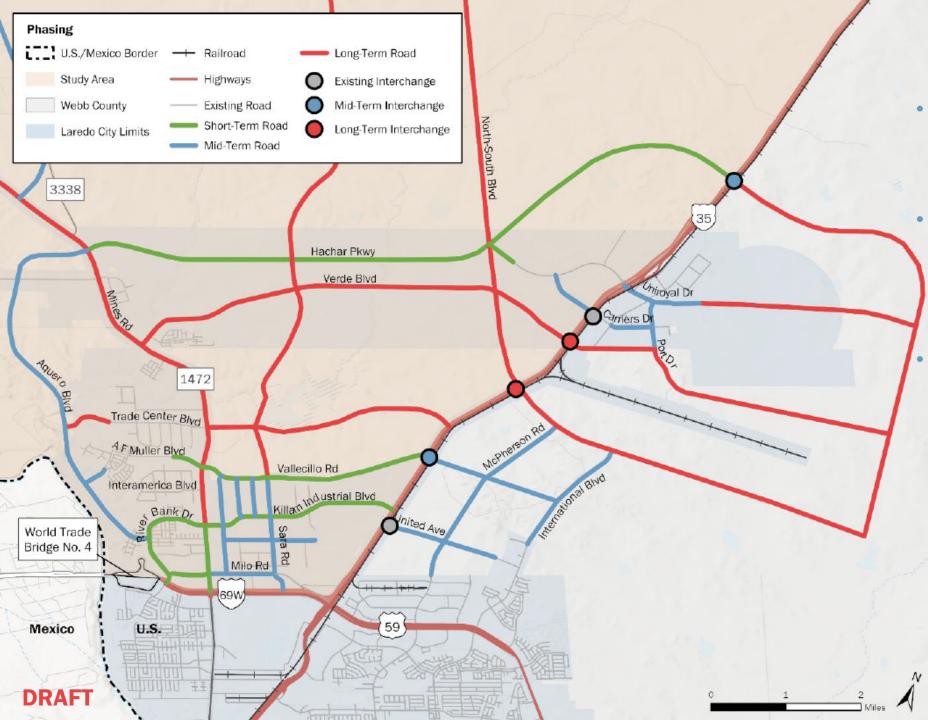






### **Priority Network**





## **Project Phasing**

#### Short-Term Projects

 Priority Network Improvements

#### Mid-Term Projects

 Critical Network Links that require development

#### **Long-Term Projects**

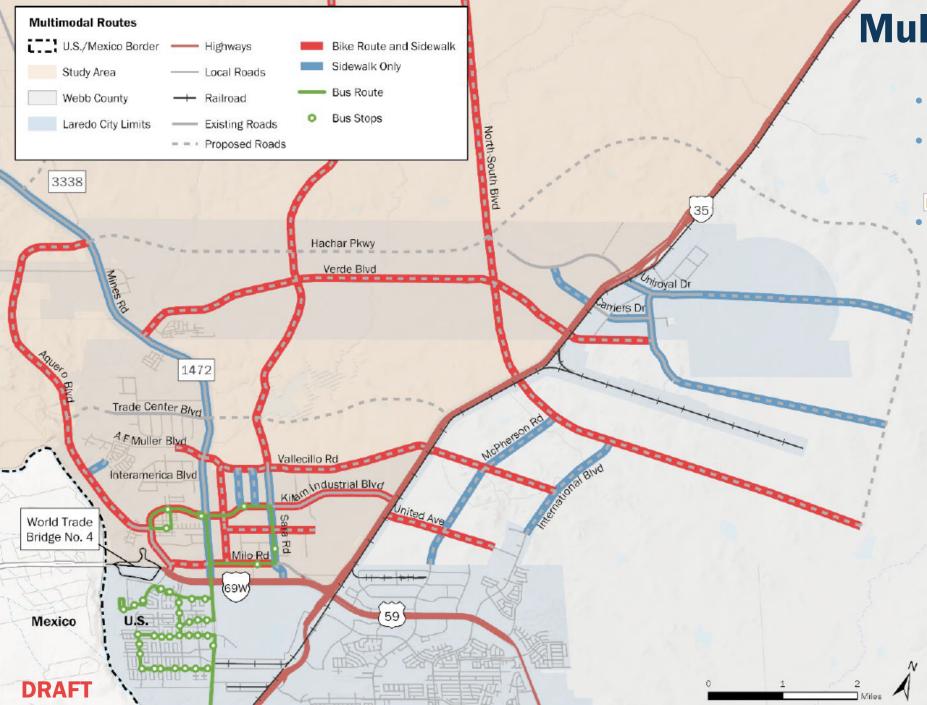
- Roadway Network
  Framework
- Continue to revisit over time

### **Project Cost and Schedule**

| Page # | 👷 List of Proposed Projects for North Laredo |            |    |               |  |  |  |  |  |  |  |  |
|--------|--|------------|----|---------------|--|--|--|--|--|--|--|--|
| Pa     | Project(s)                                   | Priority   |    | TOTAL Cost    |  |  |  |  |  |  |  |  |
| 42     | FM 1472 - Mines Road Capacity Upgrades       | Short-Term | \$ | 5,019,000     |  |  |  |  |  |  |  |  |
| 43     | Freight Network Improvements A               | Short-Term | \$ | 12,517,000    |  |  |  |  |  |  |  |  |
| 44     | Hachar Parkway A, B                          | Short-Term | \$ | 53,896,000    |  |  |  |  |  |  |  |  |
| 45     | Multimodal Improvements A, B, C, D           | Short-Term | \$ | 5,610,000     |  |  |  |  |  |  |  |  |
| 46     | Vallecillo Road A                            | Short-Term | \$ | 31,471,000    |  |  |  |  |  |  |  |  |
|        |  | Short-Term | \$ | 108,513,000   |  |  |  |  |  |  |  |  |
| 47     | Aquero Boulevard A, B, C, D                  | Mld-Term   | \$ | 59,134,000    |  |  |  |  |  |  |  |  |
| 48     | Carriers Drive A, B                          | Mld-Term   | \$ | 4,519,000     |  |  |  |  |  |  |  |  |
| 49     | Freight Network Improvements B, C            | Mld-Term   | \$ | 39,163,000    |  |  |  |  |  |  |  |  |
| 50     | Hachar Parkway C, D*, E*                     | Mid-Term   | \$ | 79,461,000    |  |  |  |  |  |  |  |  |
| 51     | Multimodal Improvements E, F, G, H           | Mld-Term   | \$ | 5,940,000     |  |  |  |  |  |  |  |  |
| 52     | Port Drive A, B*                             | Mld-Term   | \$ | 24,742,000    |  |  |  |  |  |  |  |  |
| 53     | Uniroyal Drive A, B*                         | Mld-Term   | \$ | 31,315,000    |  |  |  |  |  |  |  |  |
| 54     | Vallecillo Road B, C                         | Mld-Term   | \$ | 40,887,000    |  |  |  |  |  |  |  |  |
| 55     | FM 3338 - Las Tlendas Road                   | Mld-Term   | \$ | 45,000,000    |  |  |  |  |  |  |  |  |
| 56     | International Boulevard Extension            | Mld-Term   | \$ | 15,889,000    |  |  |  |  |  |  |  |  |
| 57     | McPherson Road Extension                     | Mld-Term   | \$ | 21,096,000    |  |  |  |  |  |  |  |  |
| 58     | United Avenue Extension                      | Mld-Term   | \$ | 16,799,000    |  |  |  |  |  |  |  |  |
|        |  | Mld-Term   | \$ | 383,945,000   |  |  |  |  |  |  |  |  |
| 59     | FM 1472 - Mines Road A, B, C                 | Long-Term  | \$ | 805,071,000   |  |  |  |  |  |  |  |  |
| 60     | North-South Boulevard A, B, C                | Long-Term  | \$ | 137,807,000   |  |  |  |  |  |  |  |  |
| 61     | Trade Center Boulevard A, B                  | Long-Term  | \$ | 24,842,000    |  |  |  |  |  |  |  |  |
| 62     | Verde Boulevard A, B, C                      | Long-Term  | \$ | 68,159,000    |  |  |  |  |  |  |  |  |
| 63     | East-West Boulevard                          | Long-Term  | \$ | 174,827,000   |  |  |  |  |  |  |  |  |
| 64     | Sara Road Extension                          | Long-Term  | \$ | 103,068,000   |  |  |  |  |  |  |  |  |
| 65     | TX 255                                       | Long-Term  | \$ | 101,250,000   |  |  |  |  |  |  |  |  |
| *      | Project component recommended as long-term   | Long-Term  | \$ | 1,415,024,000 |  |  |  |  |  |  |  |  |
|        | Full or Partial Funding programmed           |            |    |               |  |  |  |  |  |  |  |  |

| Page # | * EstImated Schedules for Recommended Projects |      |                     |    |    |    |    |    |                          |    |    |    |    |    |    |    |    |    |    |    |    |    |
|--------|--|------|---------------------|----|----|----|----|----|--------------------------|----|----|----|----|----|----|----|----|----|----|----|----|----|
| Pag    | Project(s) Years                               | s 20 | 21                  | 22 | 23 | 24 | 25 | 26 | 27                       | 28 | 29 | 30 | 31 | 32 | 33 | 34 | 35 | 36 | 37 | 38 | 39 | 40 |
| 42     | FM 1472 - Mines Road Capacity Upgrades         |      |                     | 22 |    |    |    |    |                          |    |    |    |    |    |    |    |    |    |    |    |    |    |
| 43     | Freight Network Improvements A                 |      |                     |    |    | 24 |    |    |                          |    |    |    |    |    |    |    |    |    |    |    |    |    |
| 44     | Hachar Parkway A, B                            |      |                     |    | 23 |    |    |    |                          |    |    |    |    |    |    |    |    |    |    |    |    |    |
| 45     | Multimodal Improvements A, B, C, D             |      |                     |    |    | 24 |    |    |                          |    |    |    |    |    |    |    |    |    |    |    |    |    |
| 46     | Vallecillo Road A                              |      |                     |    | 23 |    |    |    |                          |    |    |    |    |    |    |    |    |    |    |    |    |    |
|        | America Baulanaud A. B. O. D.                  |      |                     |    |    |    |    |    |                          |    |    |    |    |    |    |    |    |    |    |    |    |    |
| 47     | Aquero Boulevard A, B, C, D                    |      |                     | -  |    |    | 05 | 26 |                          |    |    |    |    |    |    |    |    |    |    |    |    |    |
| 48     | Carriers Drive A, B                            |      |                     |    |    |    | 25 |    |                          | 00 |    |    |    |    |    |    |    |    |    |    |    |    |
| 49     | Freight Network Improvements B, C              | +    |                     |    |    |    |    |    |                          | 28 |    |    |    |    |    |    |    |    |    |    |    |    |
| 50     | Hachar Parkway C                               | -    | -                   |    |    |    |    |    |                          | 28 | _  |    |    | -  |    |    |    |    | _  |    |    |    |
|        | Hachar Parkway D*, E*                          | +-   | ⊢                   |    |    |    |    |    |                          |    |    | 30 |    | 32 |    |    |    |    |    |    |    |    |
| 51     | Multimodal Improvements E, F, G, H             | +-   | ⊢                   |    |    |    |    | 26 |                          |    |    |    |    |    |    |    |    |    |    |    |    |    |
| 52     | Port Drive A                                   | -    | -                   | _  |    |    |    |    |                          | 28 | _  |    |    |    |    |    |    |    |    |    |    |    |
|        | Port Drive B*                                  | +-   | ┝                   | ┣— |    |    |    |    |                          |    |    | 30 |    |    |    |    |    |    |    |    |    |    |
| 53     | Uniroyal Drive A                               | -    | -                   |    |    |    |    |    |                          | 28 |    |    |    |    |    |    |    |    |    |    |    |    |
|        | Uniroyal Drive B*                              | _    | ⊢                   |    |    |    |    |    |                          |    |    | 30 |    |    |    |    |    |    |    |    |    |    |
| 54     | Vallecillo Road B, C                           | +    |                     |    |    |    |    | 26 |                          |    |    |    |    |    |    |    |    |    |    |    |    |    |
| 55     | FM 3338 - Las Tiendas Road                     | _    | ⊢                   |    |    |    |    |    |                          |    | 29 |    |    |    |    |    |    |    |    |    |    |    |
| 56     | International Boulevard Extension              | _    |                     |    |    |    |    |    | 27                       |    |    |    |    |    |    |    |    |    |    |    |    |    |
| 57     | McPherson Road Extension                       | _    | ⊢                   |    |    |    |    |    | 27                       |    |    |    |    |    |    |    |    |    |    |    |    |    |
| 58     | United Avenue Extension                        |      |                     |    |    |    |    |    | 27                       |    |    |    |    |    |    |    |    |    |    |    |    |    |
| 59     | FM 1472 - Mines Road A, B, C                   |      |                     |    |    |    |    |    |                          |    |    |    |    |    | 33 |    |    |    |    |    |    |    |
| 60     | North-South Boulevard A, B, C                  | +    | ⊢                   |    |    |    |    |    |                          |    |    | 30 |    | 32 |    |    |    |    |    |    |    |    |
| 61     | Trade Center Boulevard A, B                    | +    | ⊢                   |    |    |    |    |    |                          |    |    |    |    | 32 |    | 34 |    |    |    |    |    |    |
| 62     | Verde Boulevard A, B, C                        | +    |                     |    |    |    |    |    |                          |    |    |    |    |    |    |    |    | 36 |    |    |    |    |
| 63     | East-West Boulevard                            | +    | $\vdash$            |    |    |    |    |    |                          |    |    |    |    |    |    |    |    |    |    |    |    | 40 |
| 64     | Sara Road Extension                            |      | $\square$           |    |    |    |    |    |                          |    |    |    |    |    |    |    |    |    |    | 38 |    |    |
| 65     | TX 255   |      | $\square$           |    |    |    |    |    |                          |    |    |    |    |    |    |    |    |    |    |    |    | 40 |
| *      | Project component recommended as long-term     |      |                     |    |    |    |    |    |                          |    |    |    |    |    |    |    |    |    |    |    |    |    |
|        |  |      | Initiation Planning |    |    |    |    |    | Development Construction |    |    |    |    |    |    |    |    |    |    |    |    |    |
|        |  |      |                     |    |    |    |    |    |                          |    |    |    |    |    |    |    |    |    |    |    |    |    |

DRAFT – Costs and Schedules subject to change upon further review.



## **Multimodal Network**

- El Metro Route 17
- Bike Network
  - Shared-Use Paths
  - **Pedestrian Safety**

- Circulated Draft Report February 10, 2020
- Collect comments on Draft Report February 21, 2020
- Commissioner's Court Briefing February 24, 2020
- City Council Briefing March 3, 2020
- Publish Final version on WCCL RMA website March 9, 2020